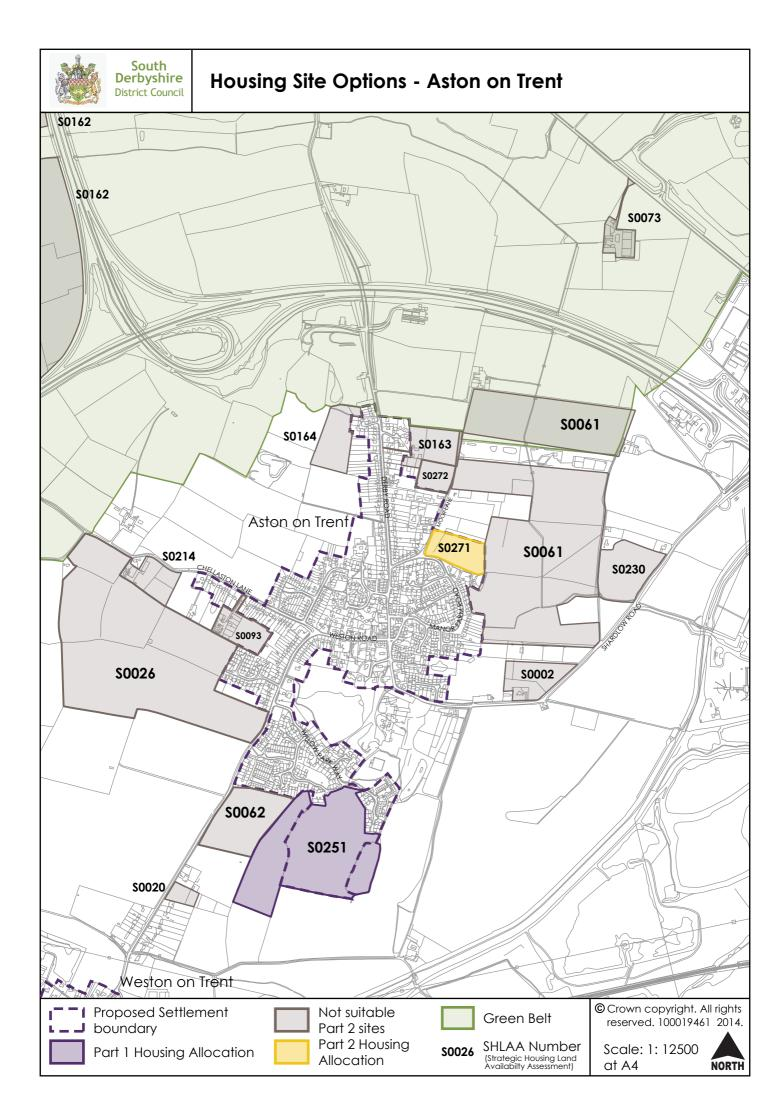
# Appendix B

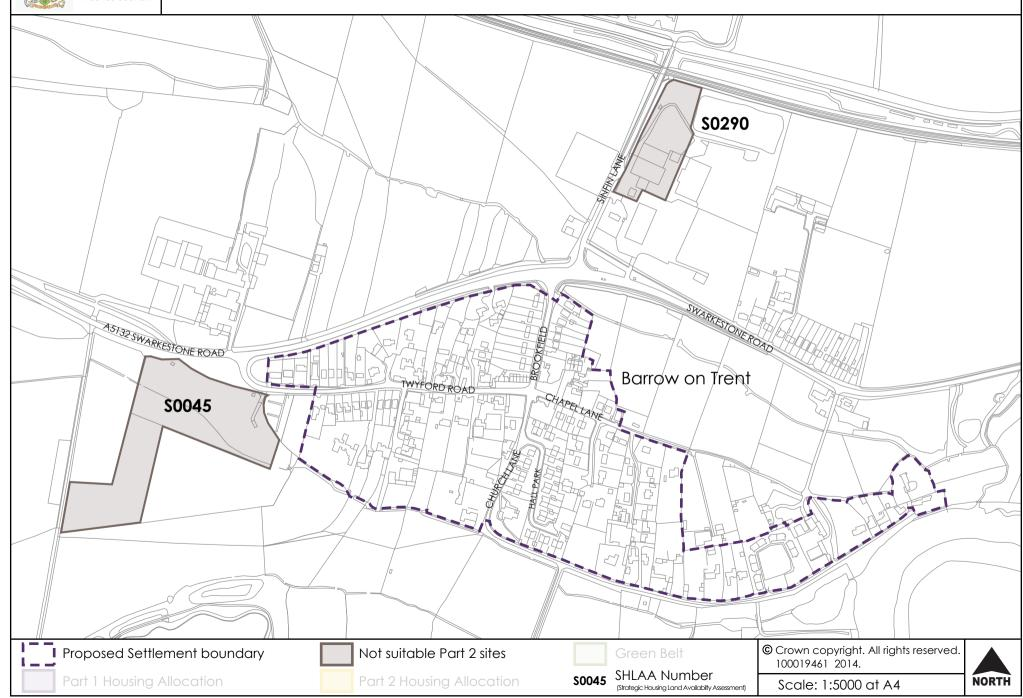
Housing Sites Maps

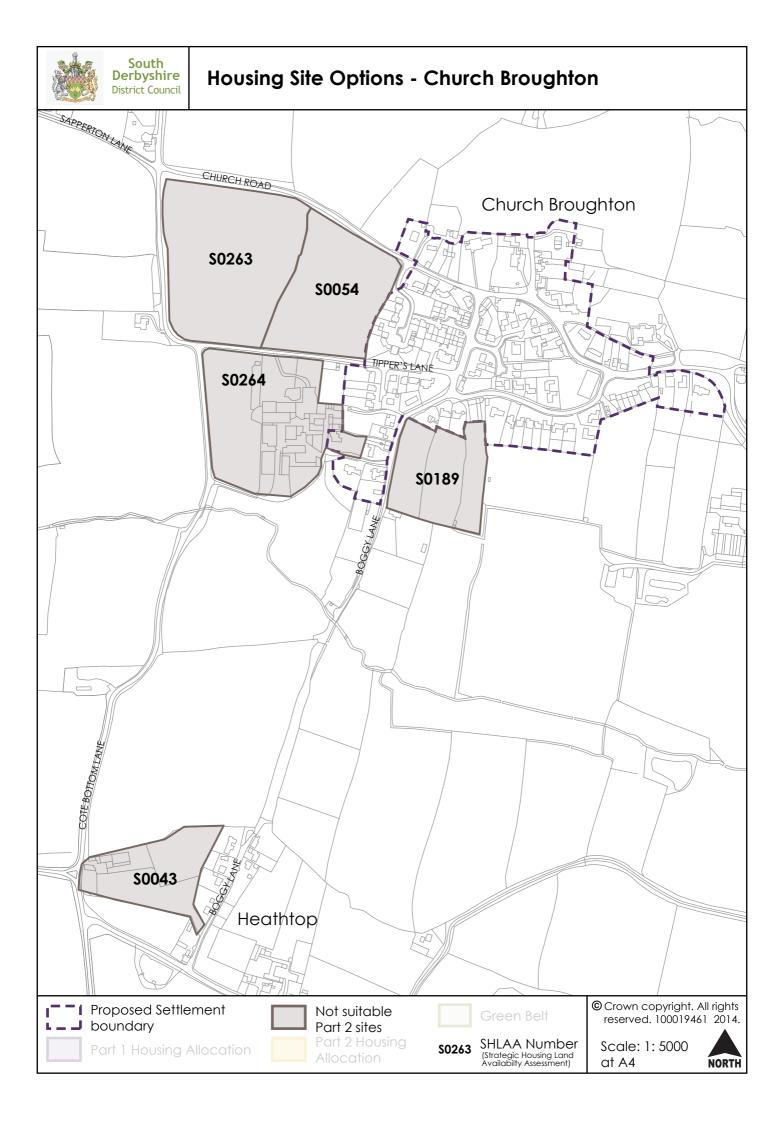


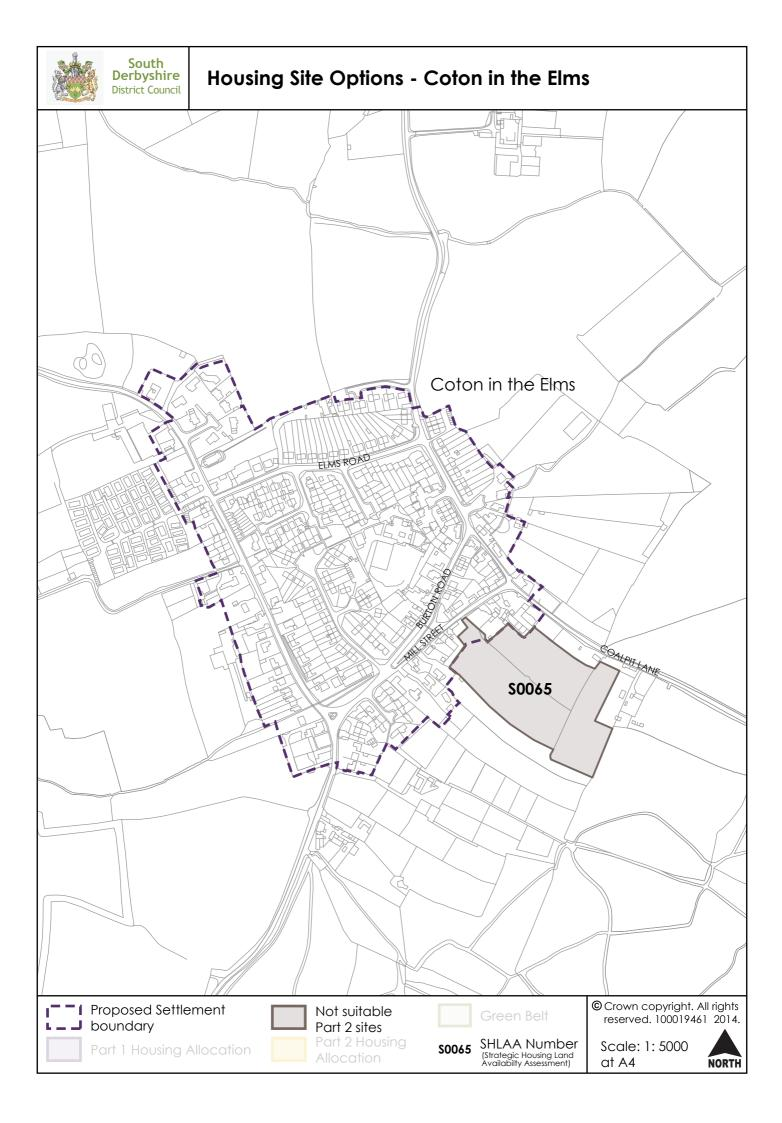




#### Housing Site Options - Barrow on Trent Village

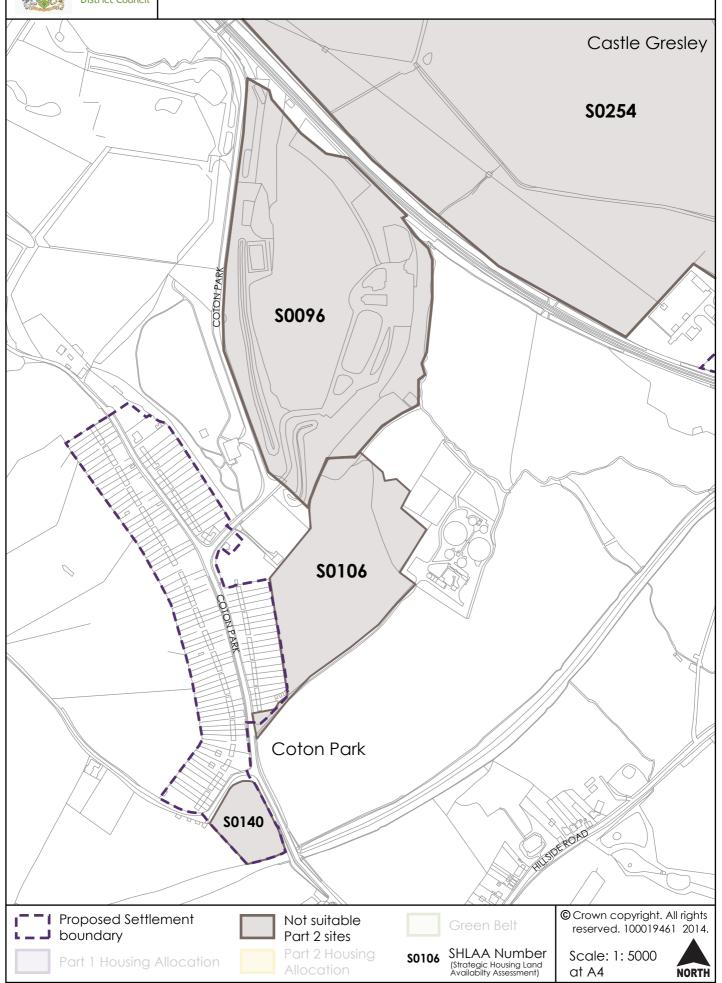







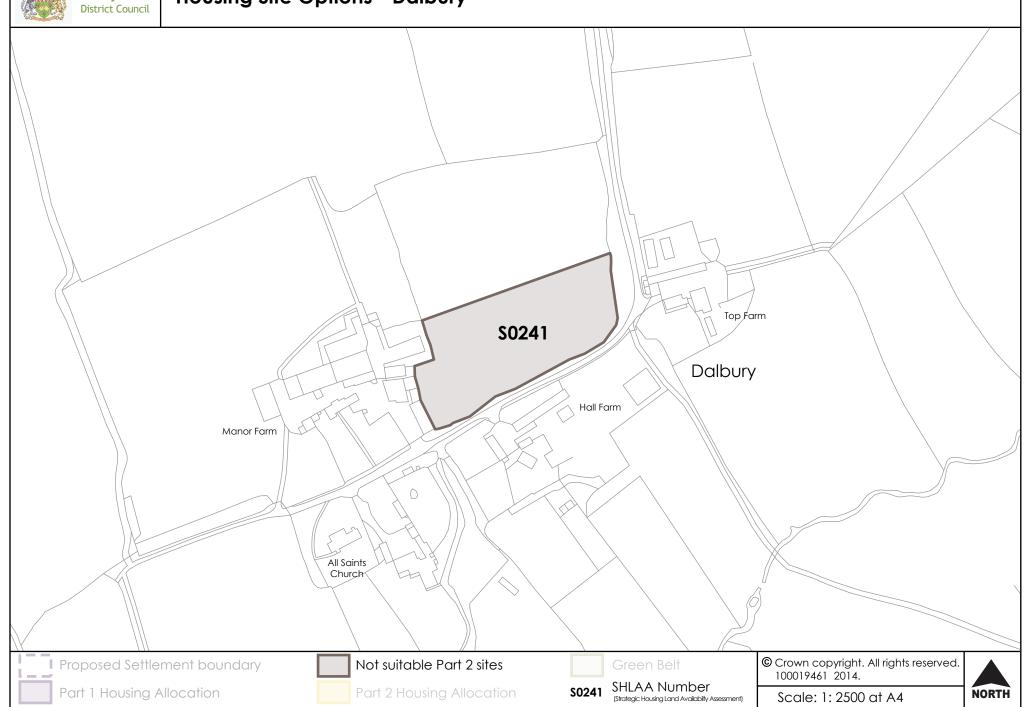


#### **Housing Site Options - Coton Park**



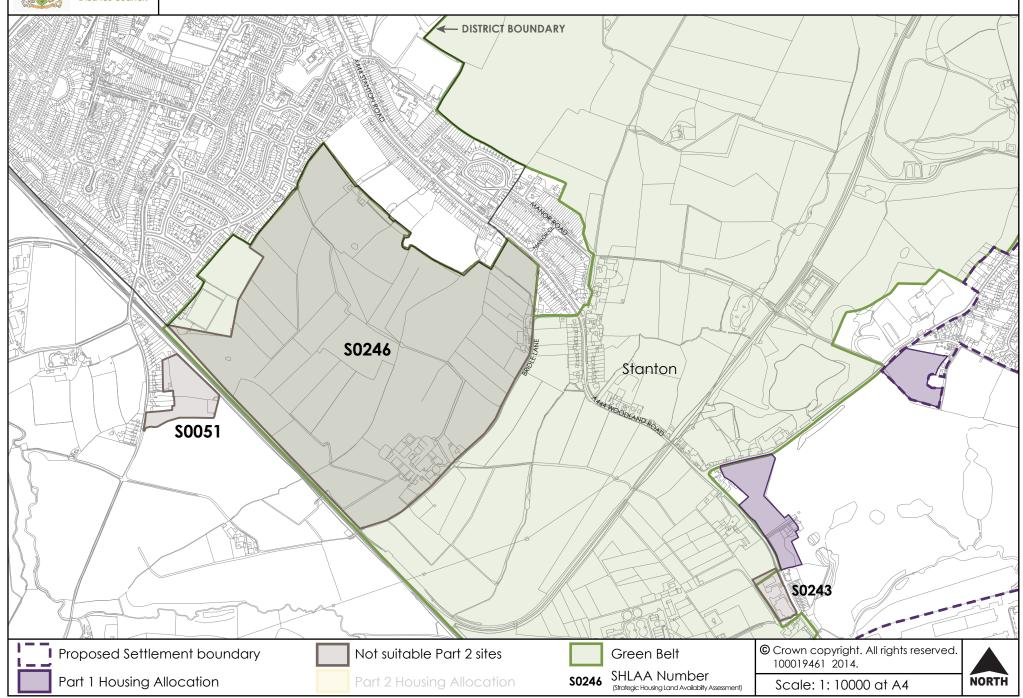


#### **Housing Site Options - Dalbury**



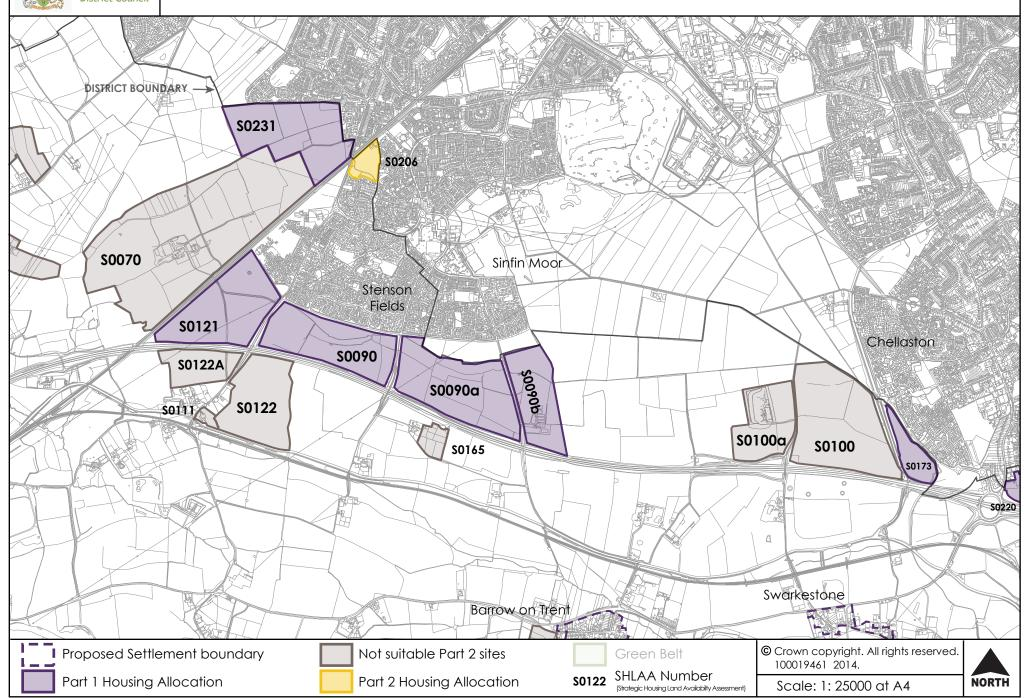


# **Housing Site Options - Drakelow and Stanton**



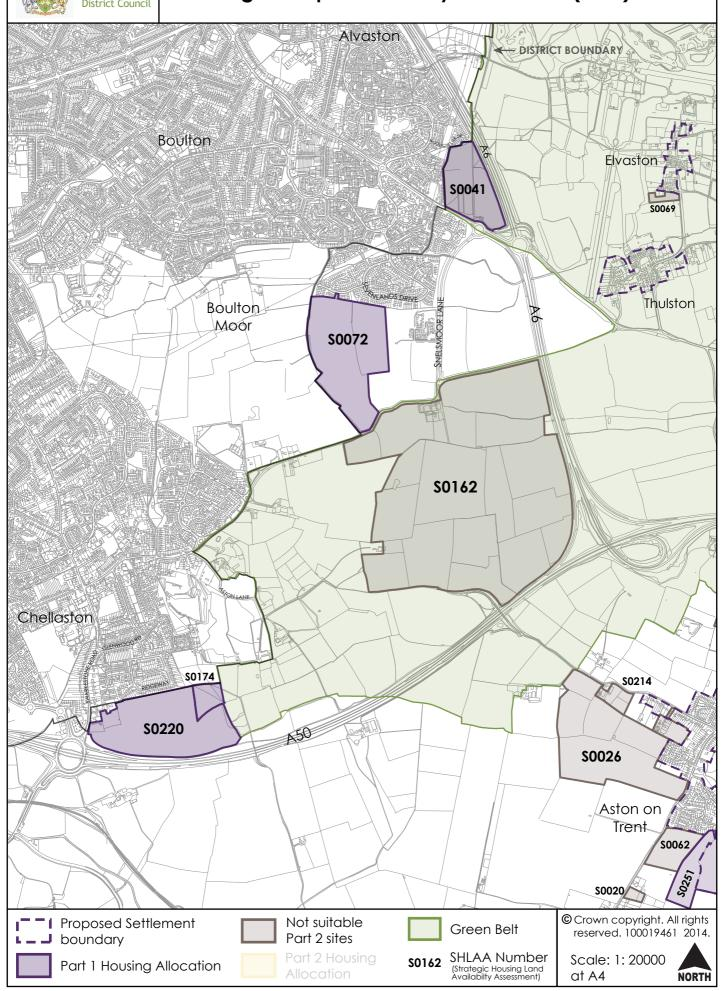


#### Housing Site Options - DUA (Derby Urban Area) Central



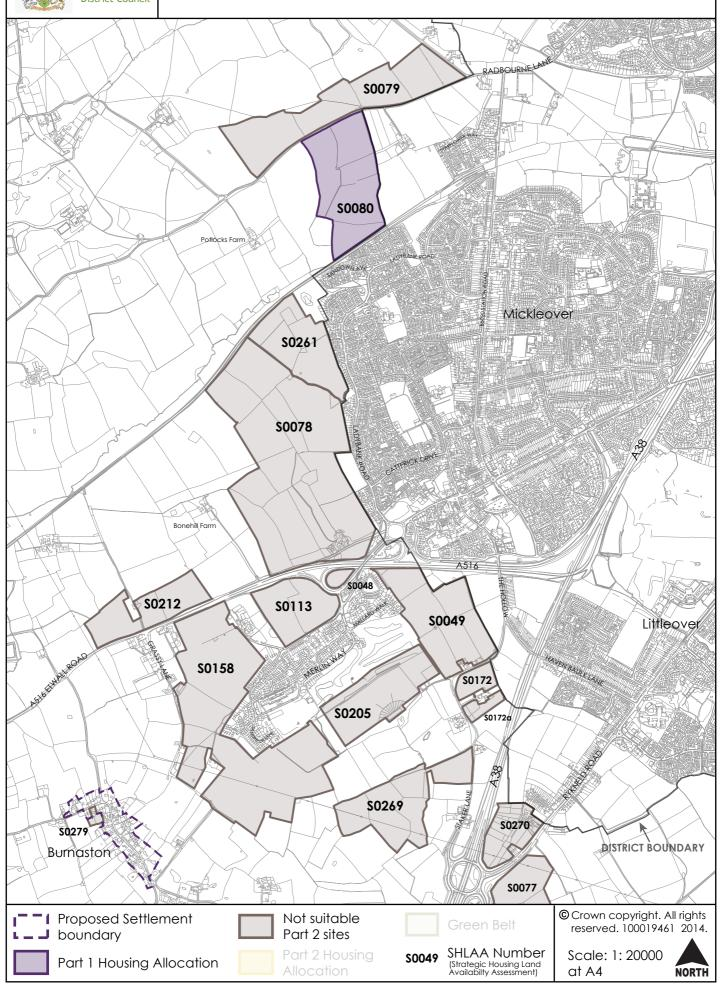


#### Housing Site Options - Derby Urban Area (DUA) East



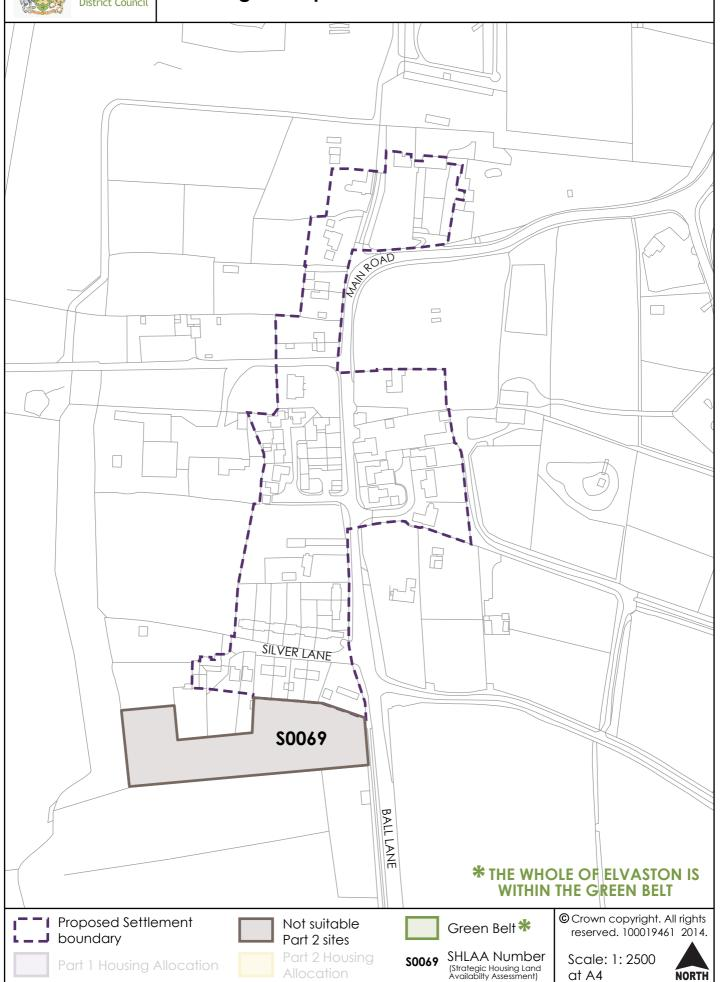


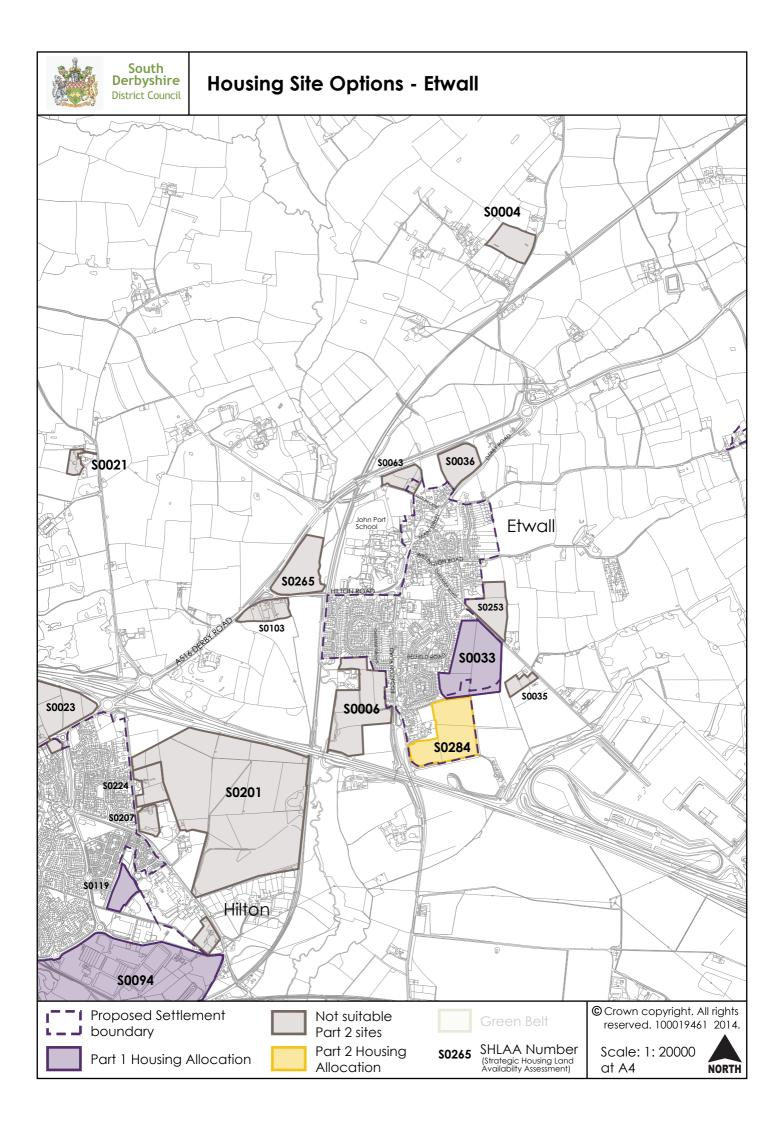
# Housing Site Options - DUA (Derby Urban Area) West

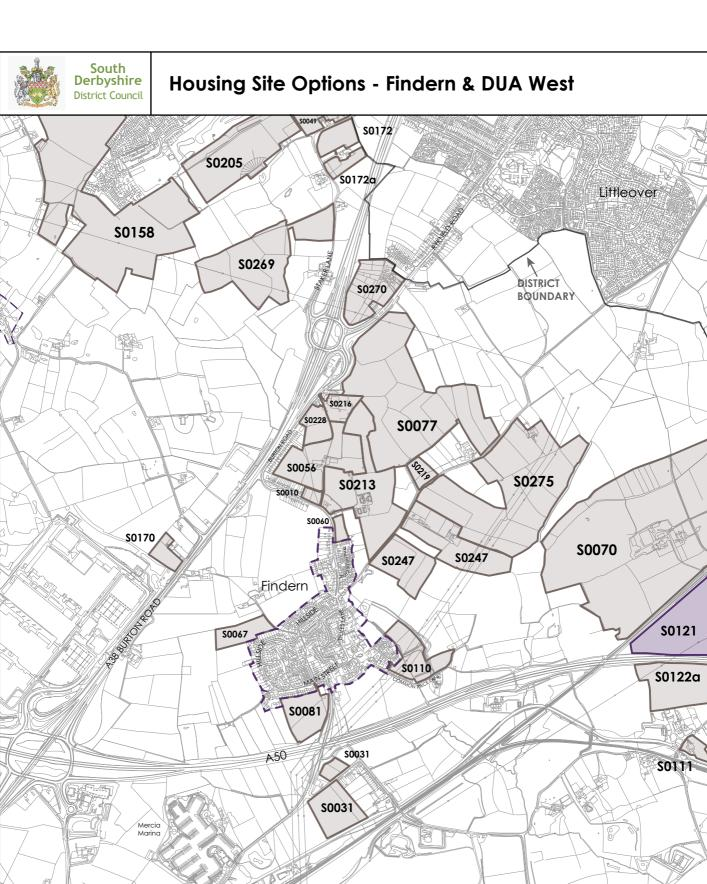


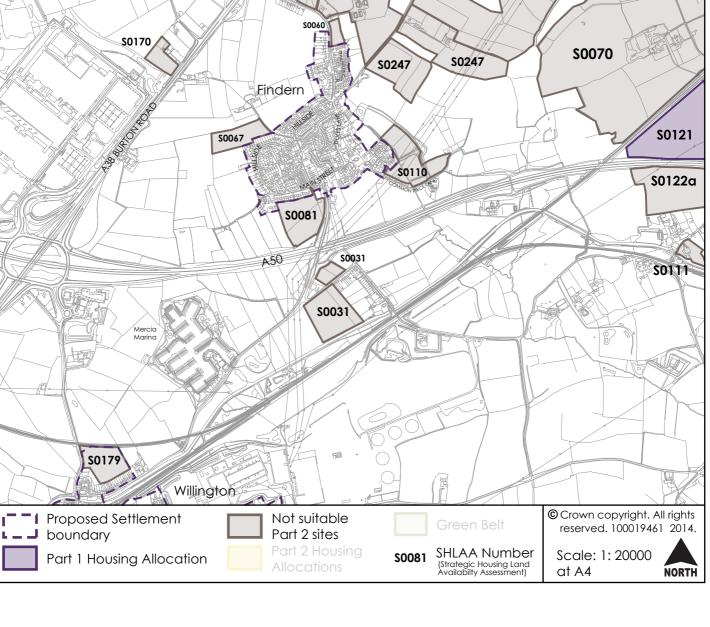


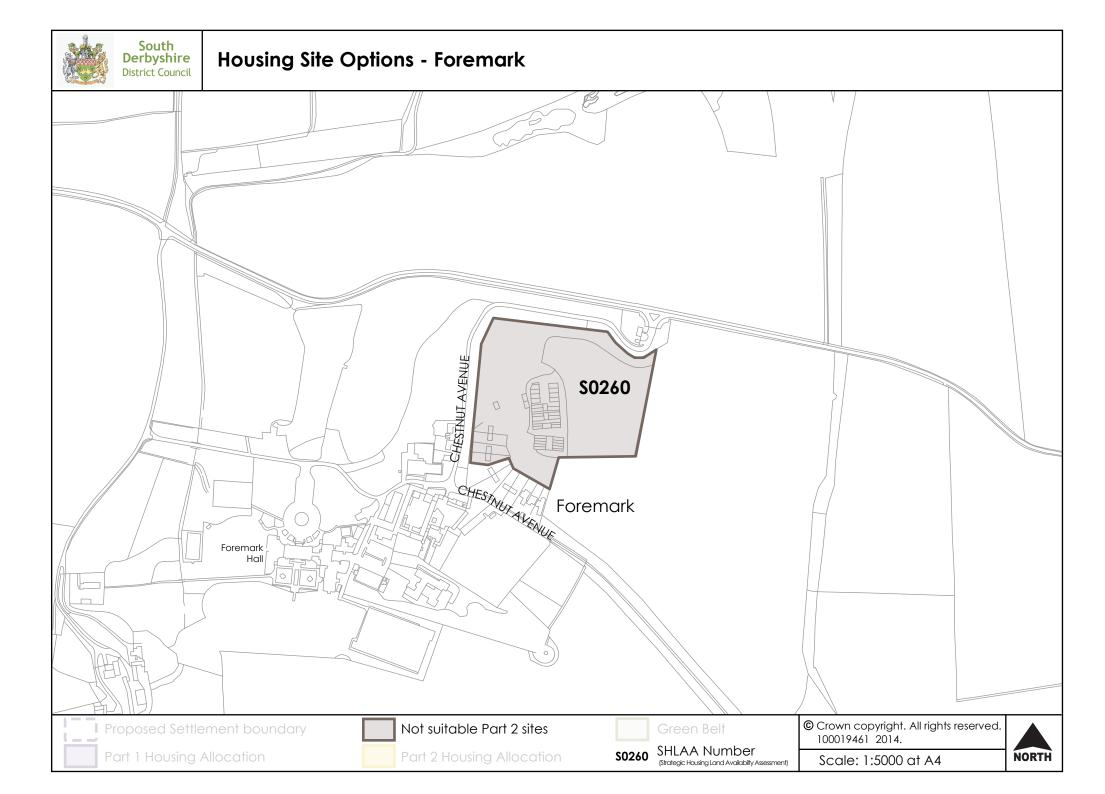
#### **Housing Site Options - Elvaston**





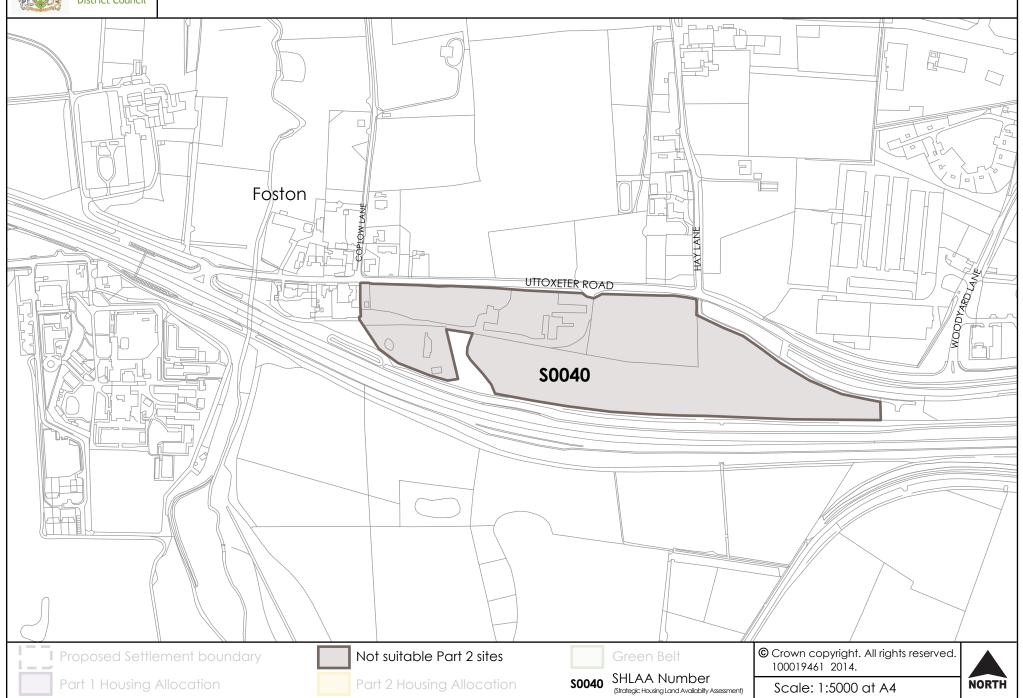






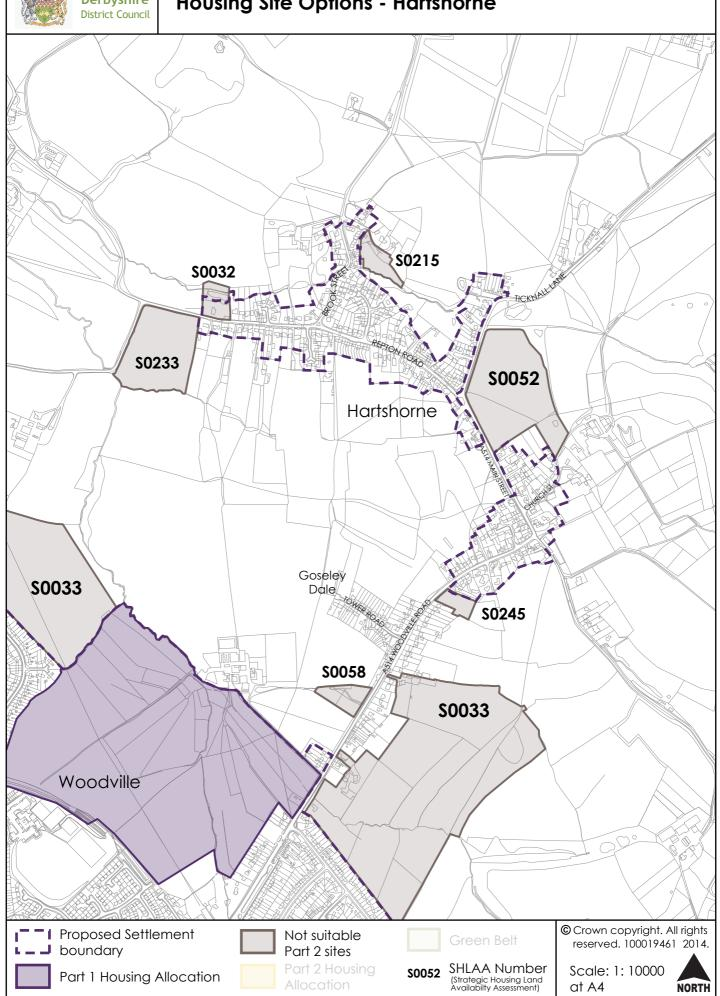


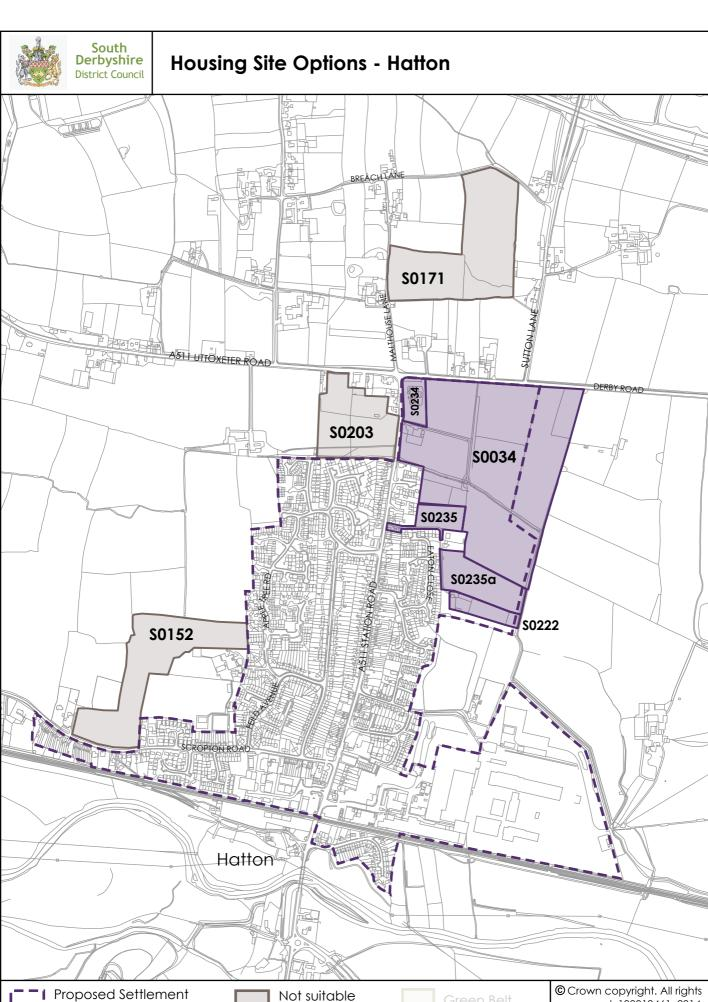
#### **Housing Site Options - Foston**





# **Housing Site Options - Hartshorne**







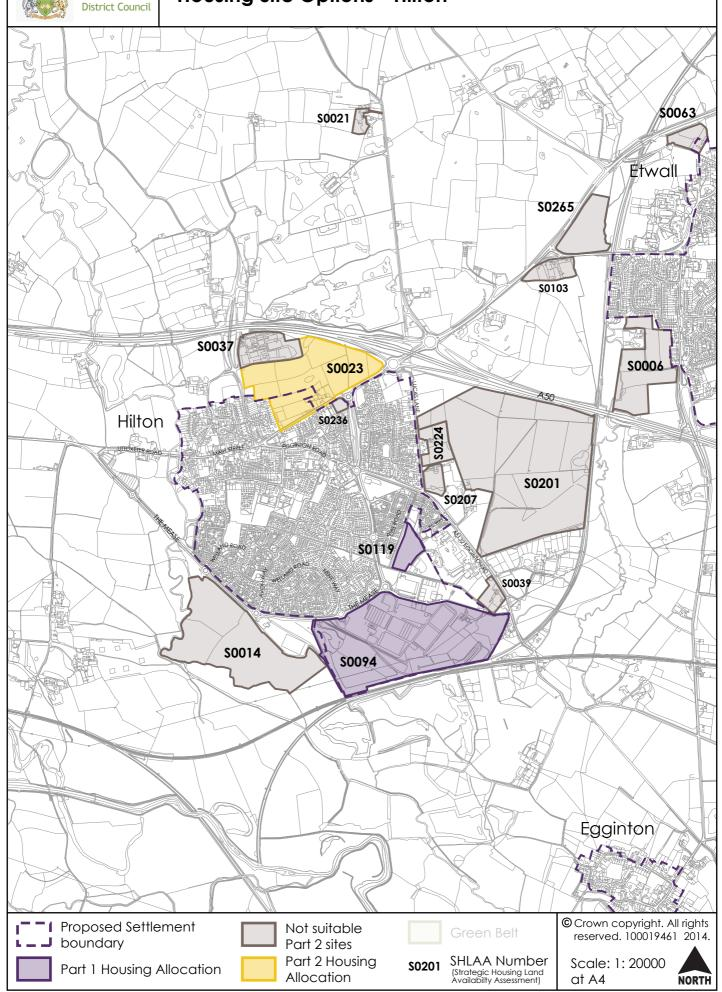
© Crown copyright. All rights reserved. 100019461 2014.

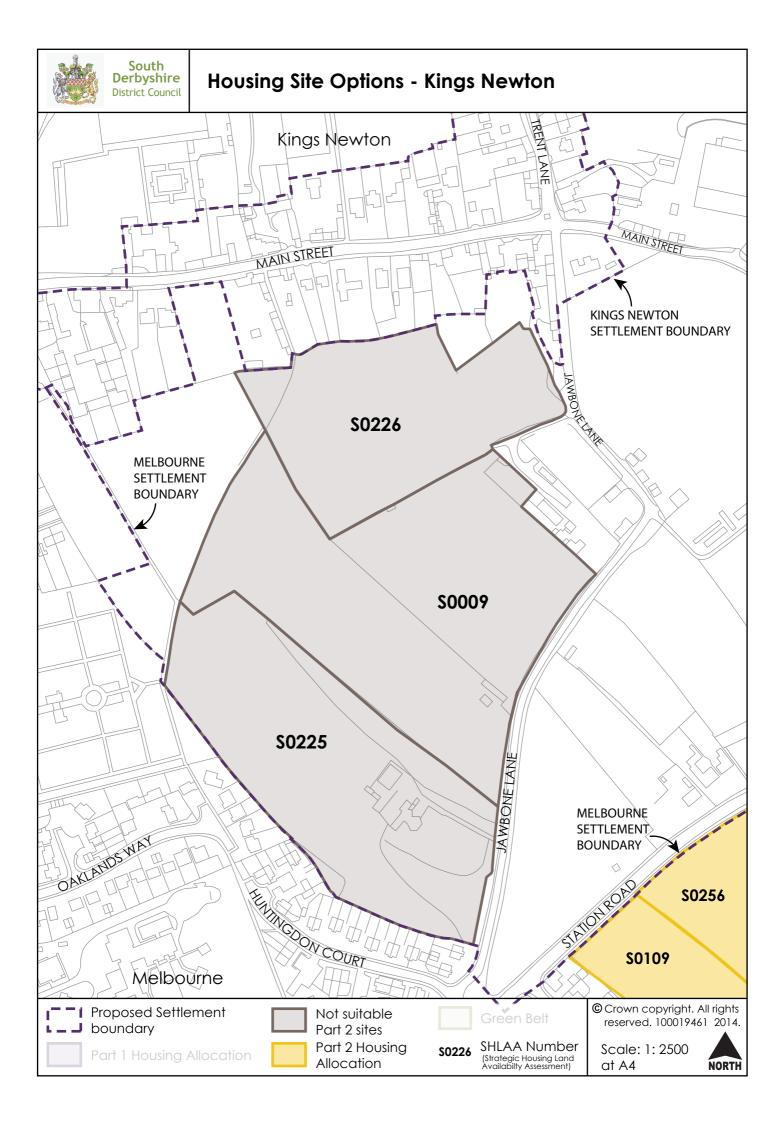
Scale: 1: 10000 at A4

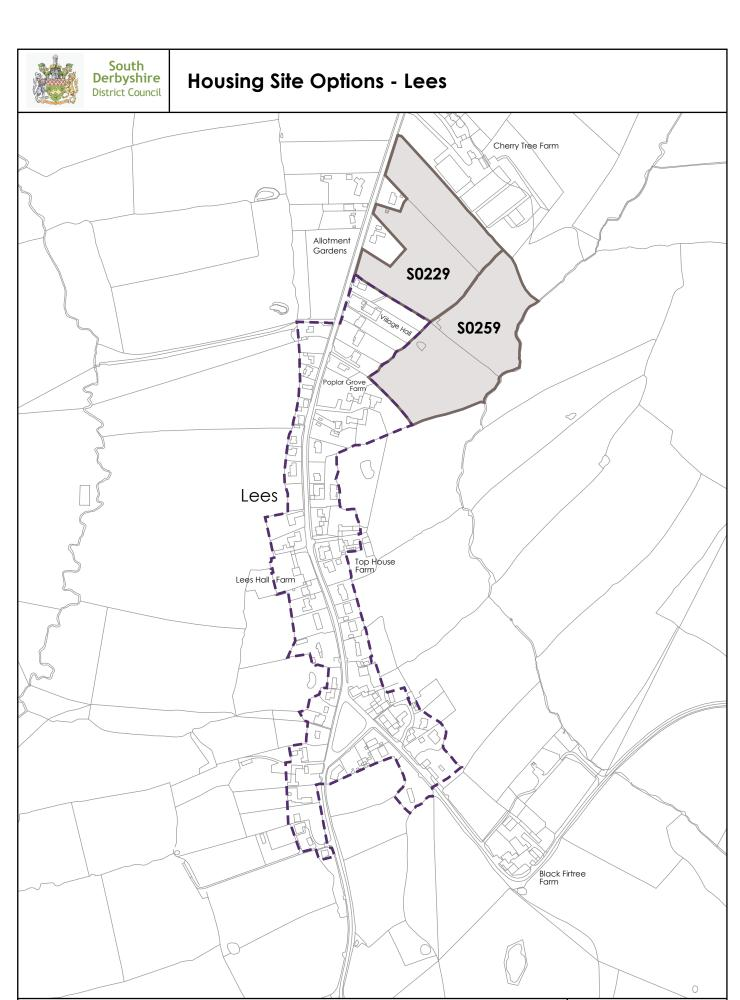
NORTH



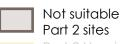
# **Housing Site Options - Hilton**











Green

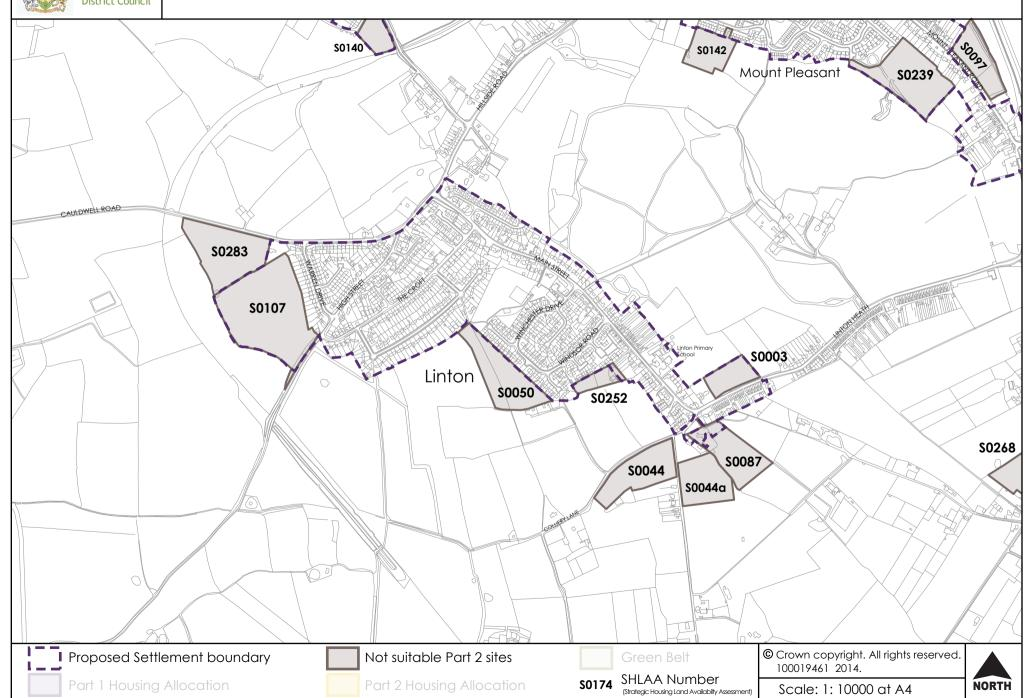
© Crown copyright. All rights reserved. 100019461 2014.

S0229 SHLAA Number (Strategic Housing Land Availabilty Assessment) Scale: 1: 5000 at A4



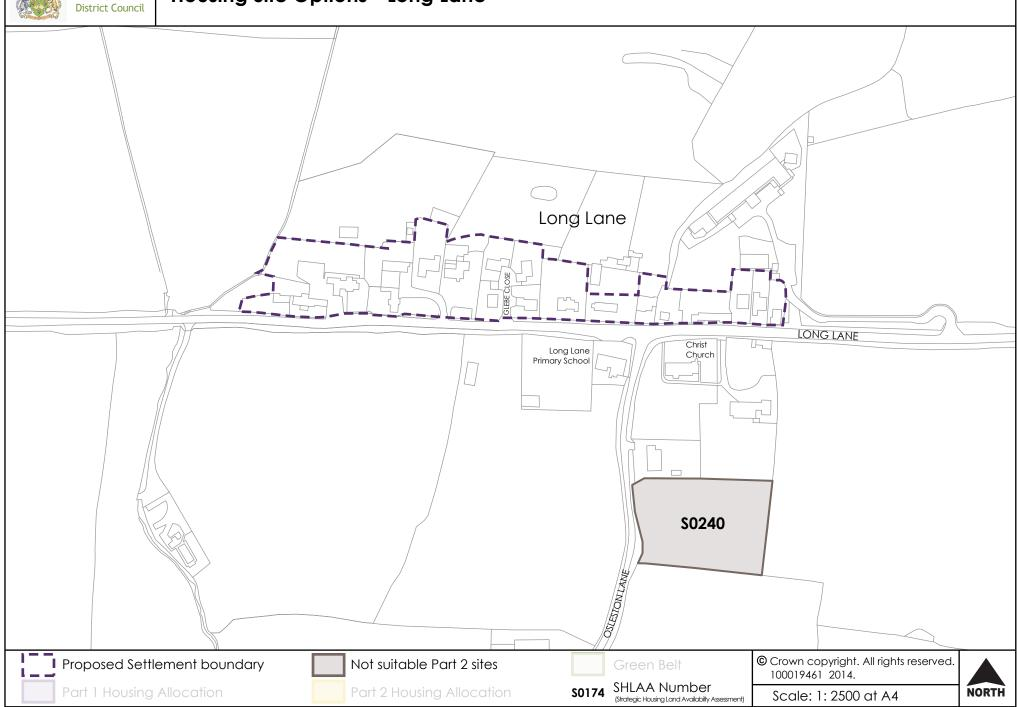


# **Housing Site Options - Linton**



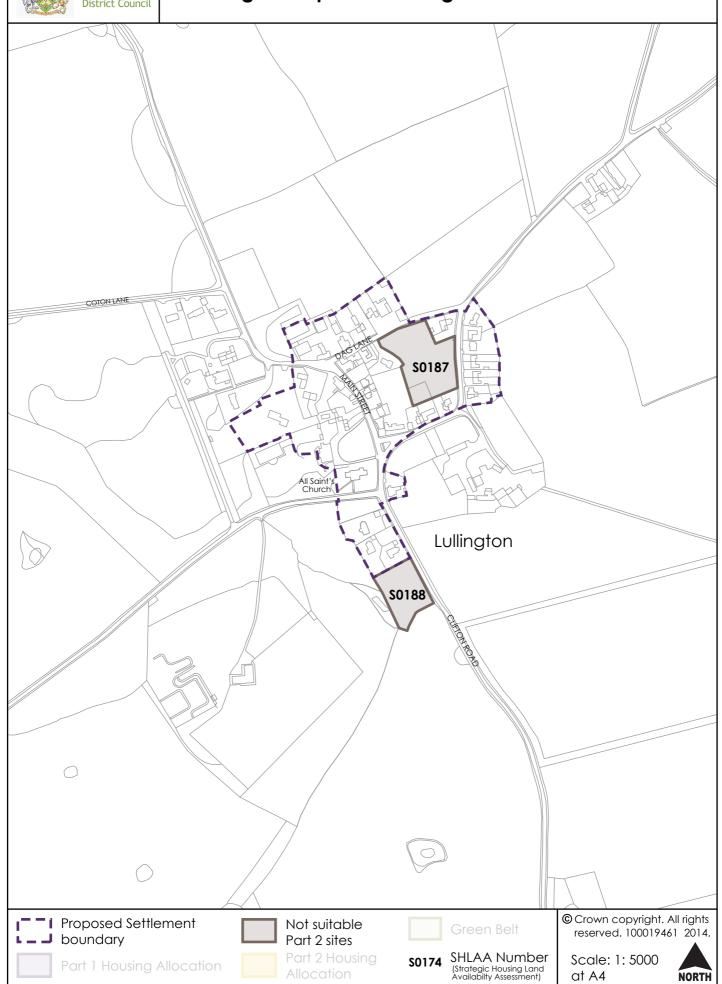


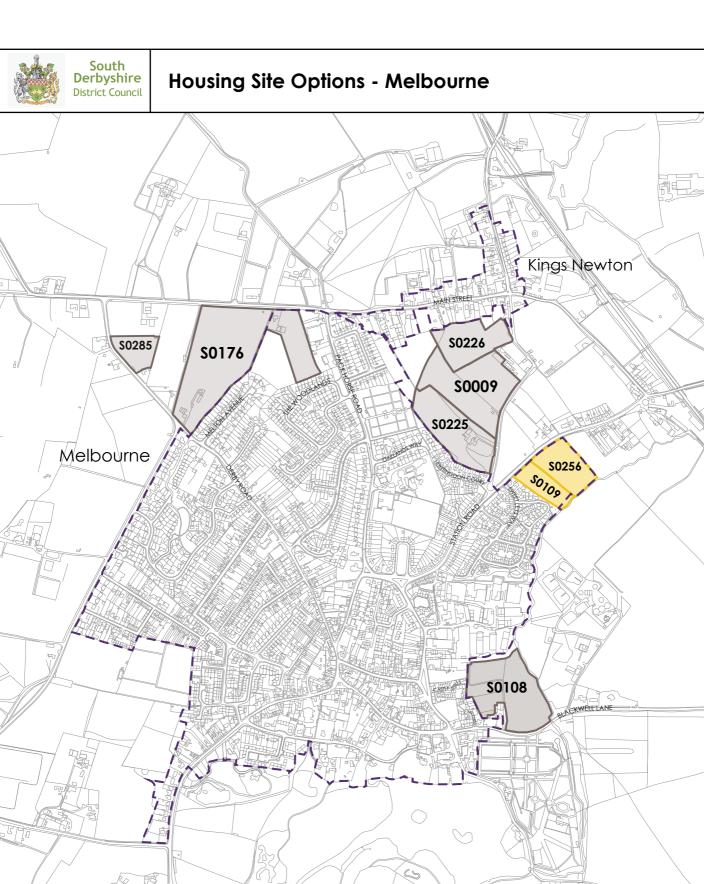
#### **Housing Site Options - Long Lane**

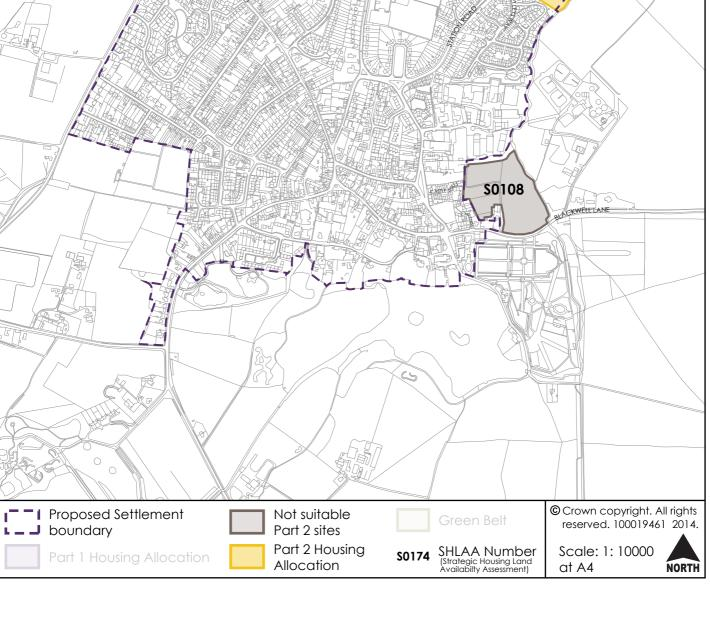


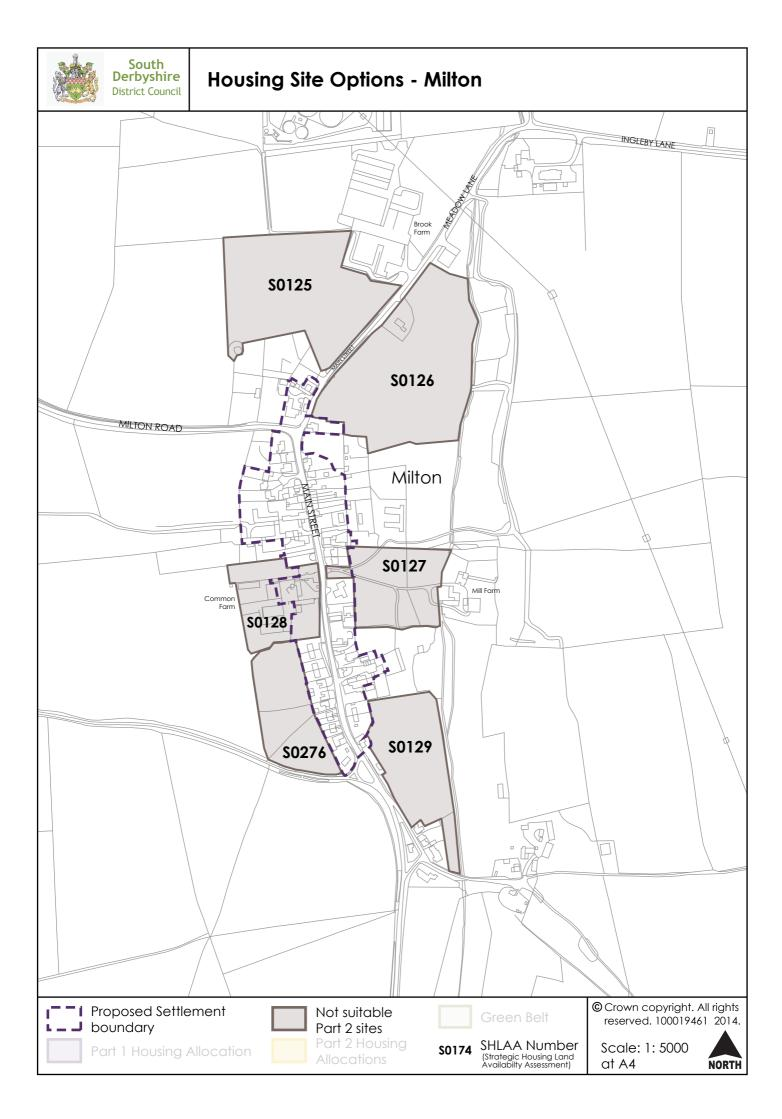


# **Housing Site Options - Lullington**



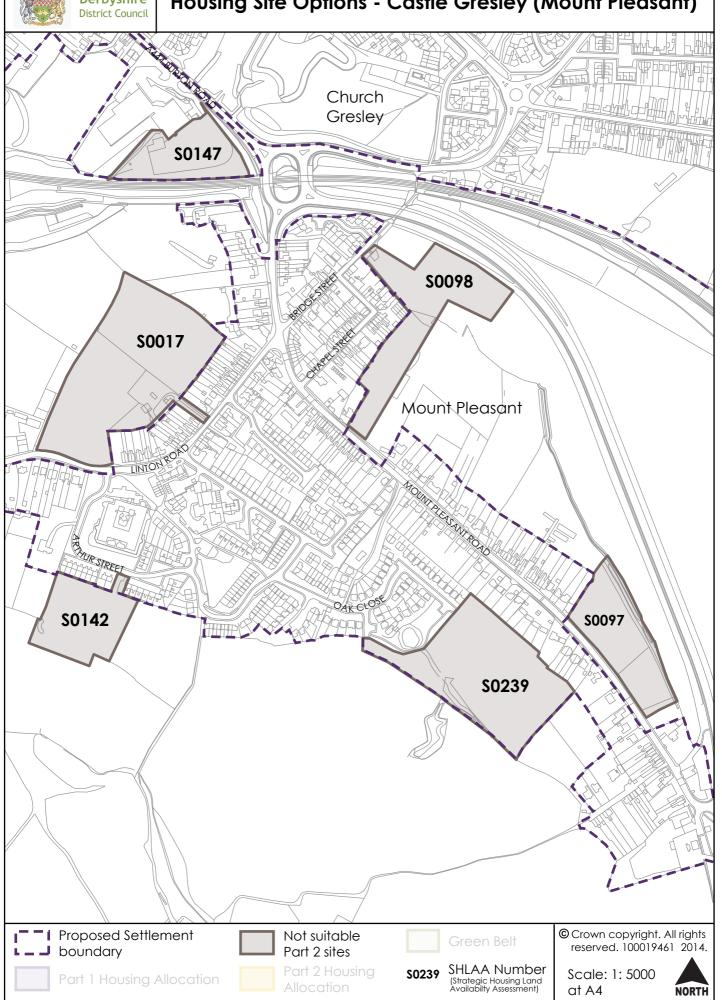






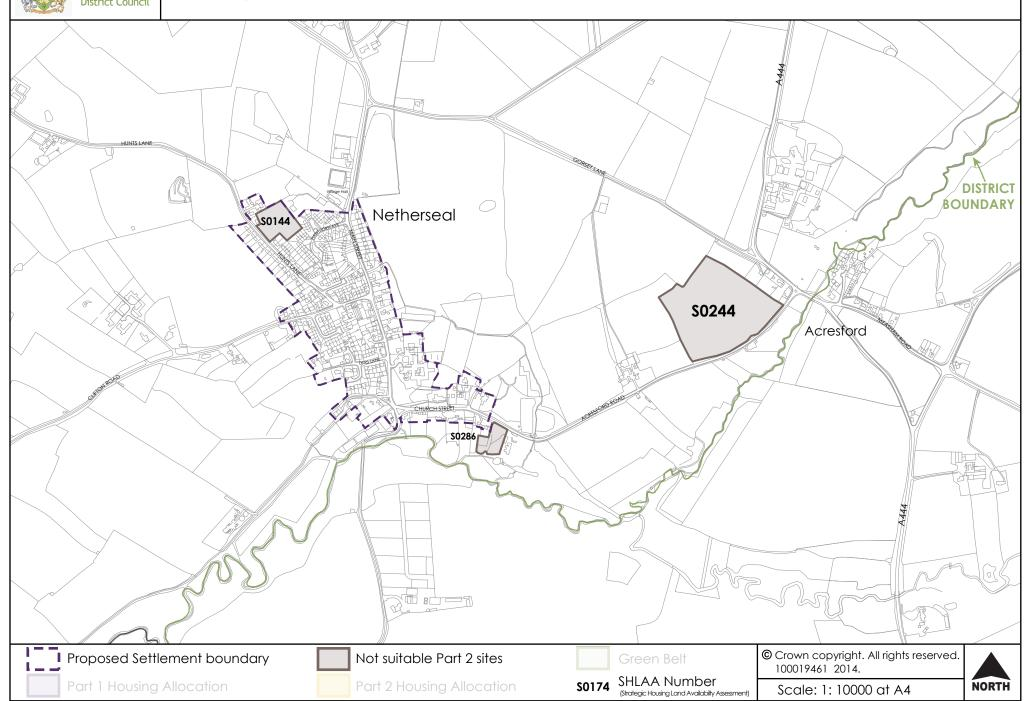


#### **Housing Site Options - Castle Gresley (Mount Pleasant)**



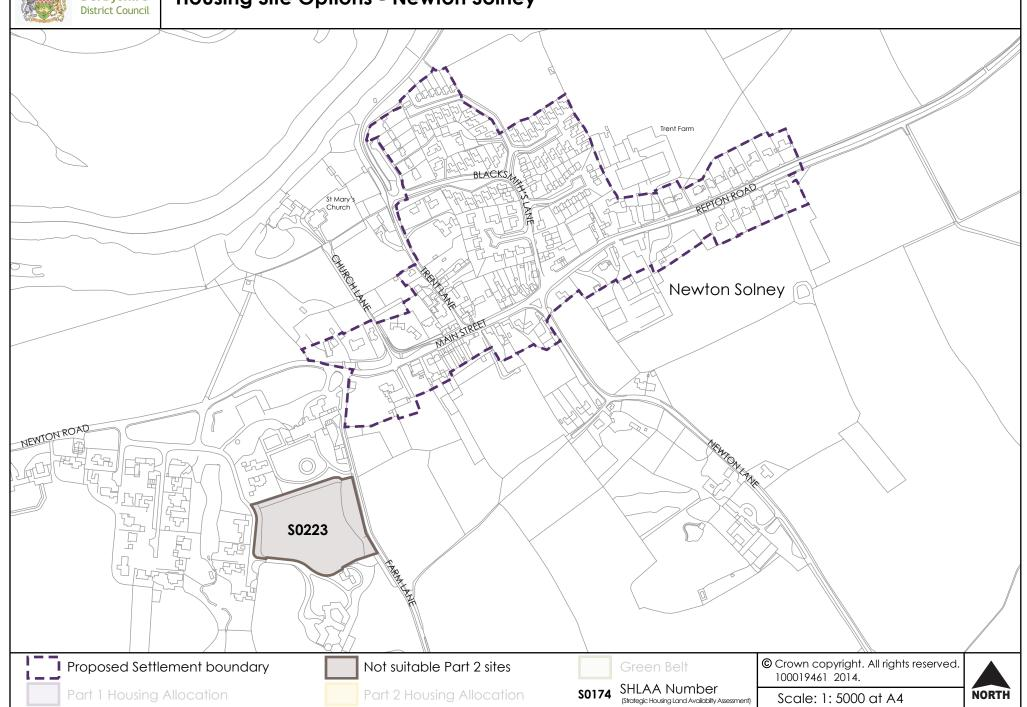


#### **Housing Site Options - Netherseal and Acresford**



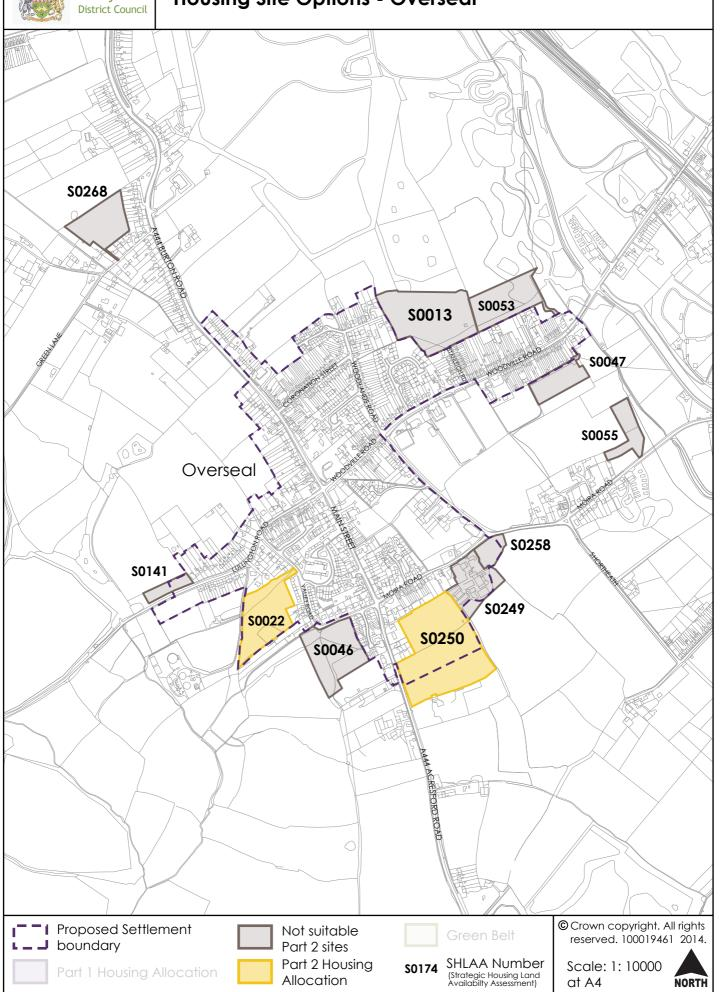


#### **Housing Site Options - Newton Solney**



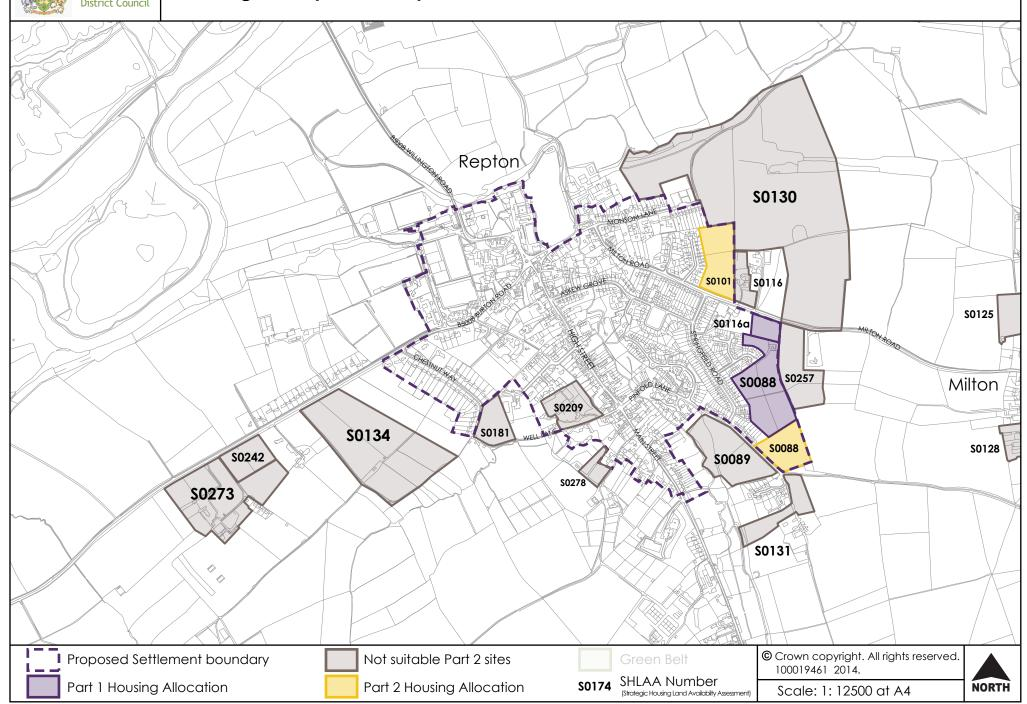


#### **Housing Site Options - Overseal**



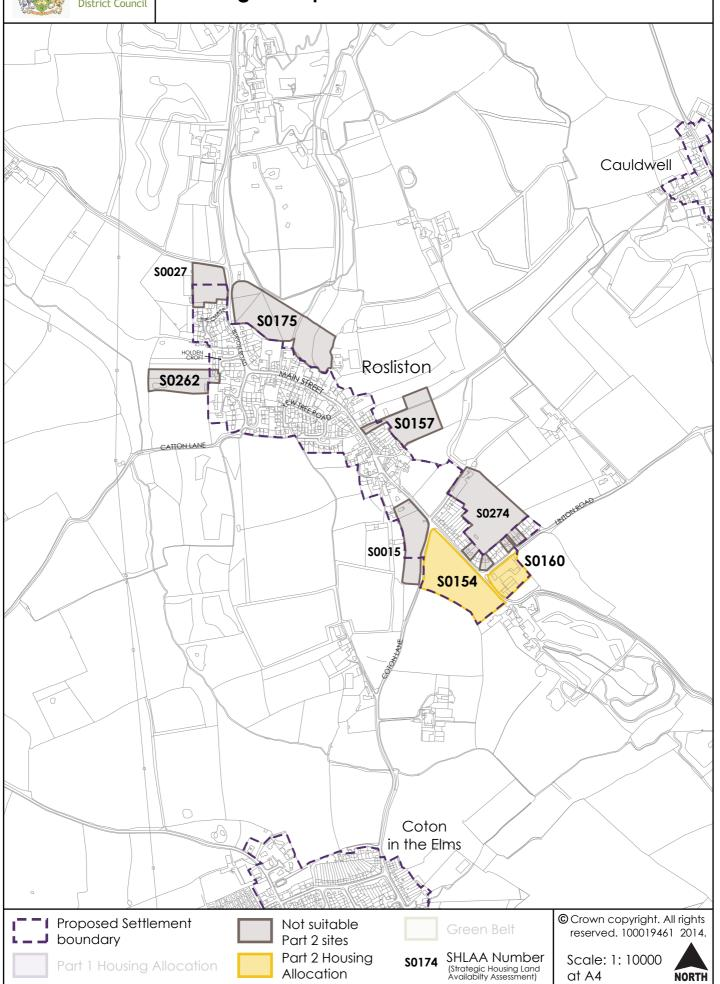


#### **Housing Site Options - Repton**



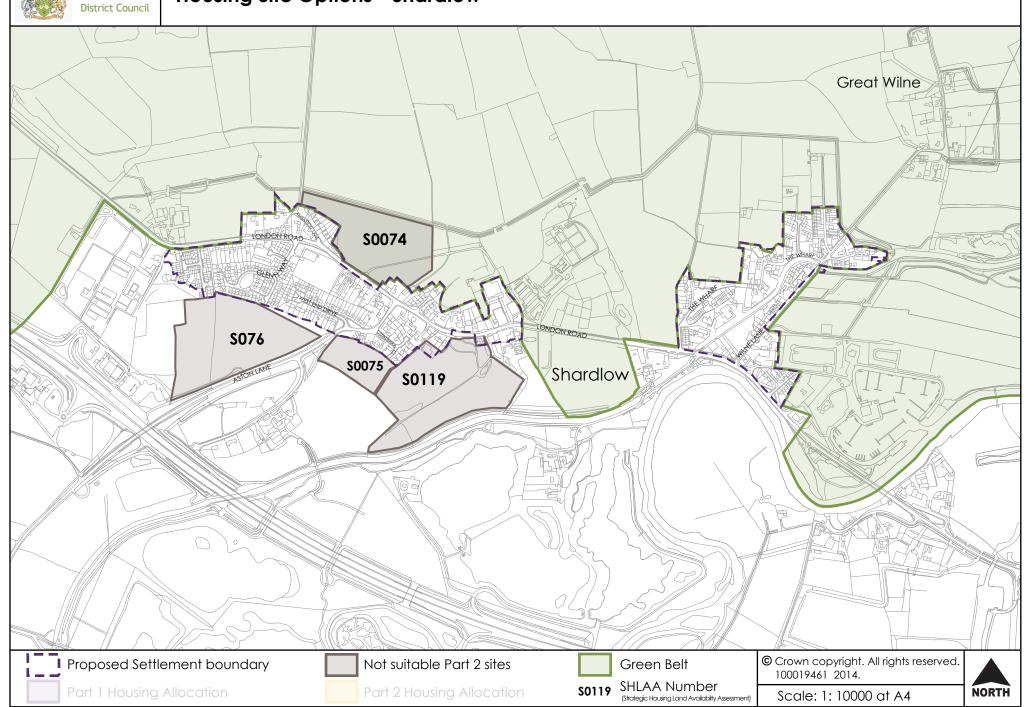


# **Housing Site Options - Rosliston**



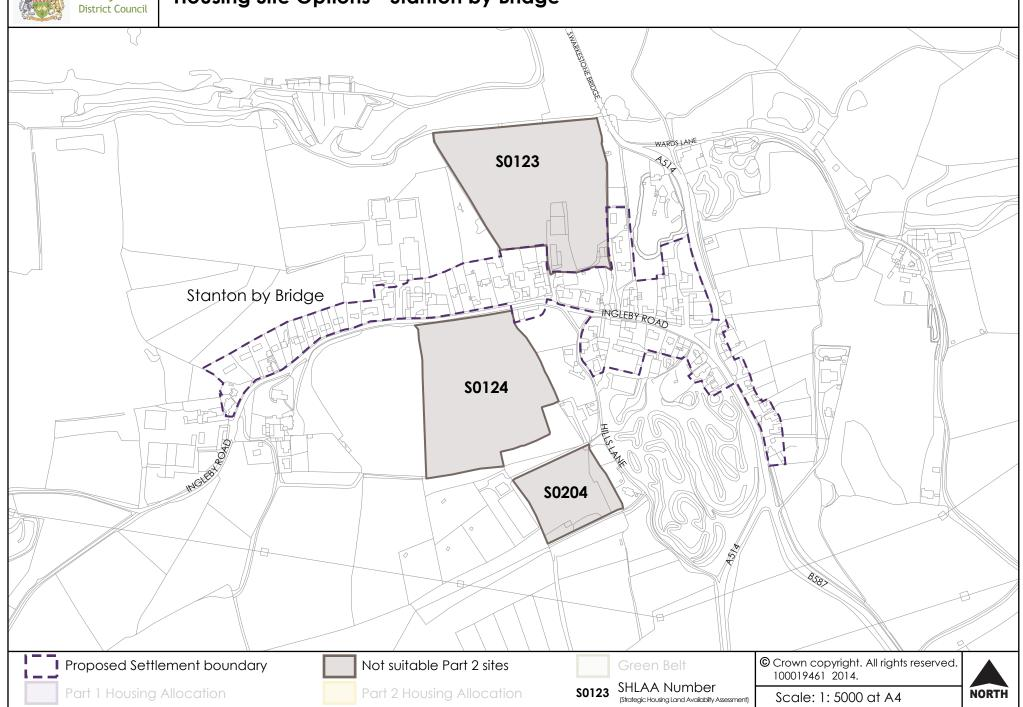


#### **Housing Site Options - Shardlow**



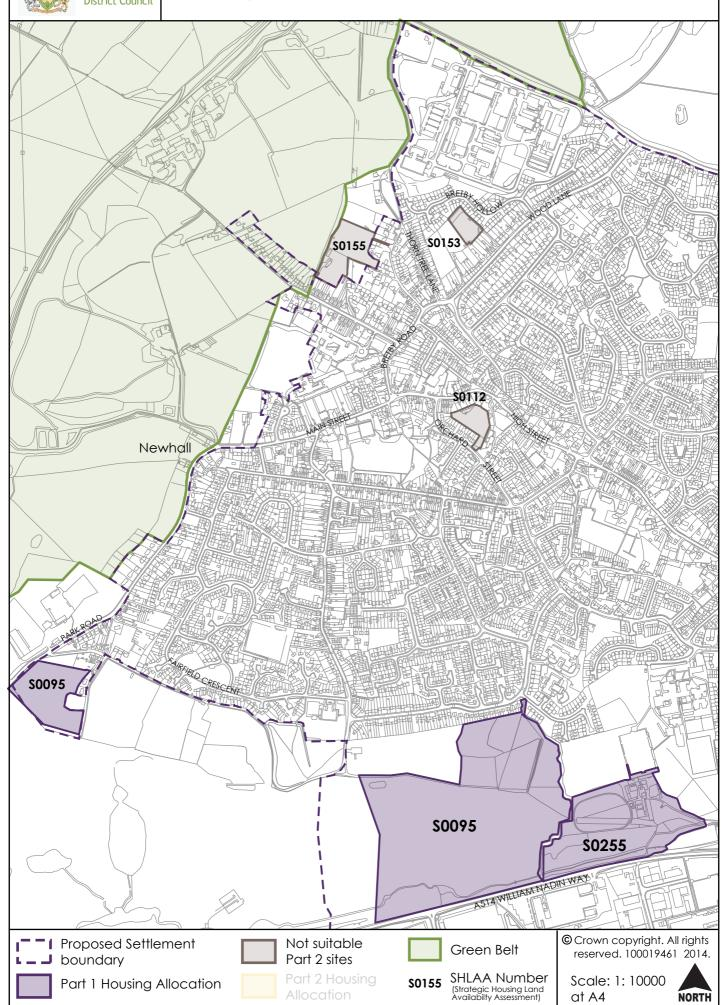


#### Housing Site Options - Stanton by Bridge



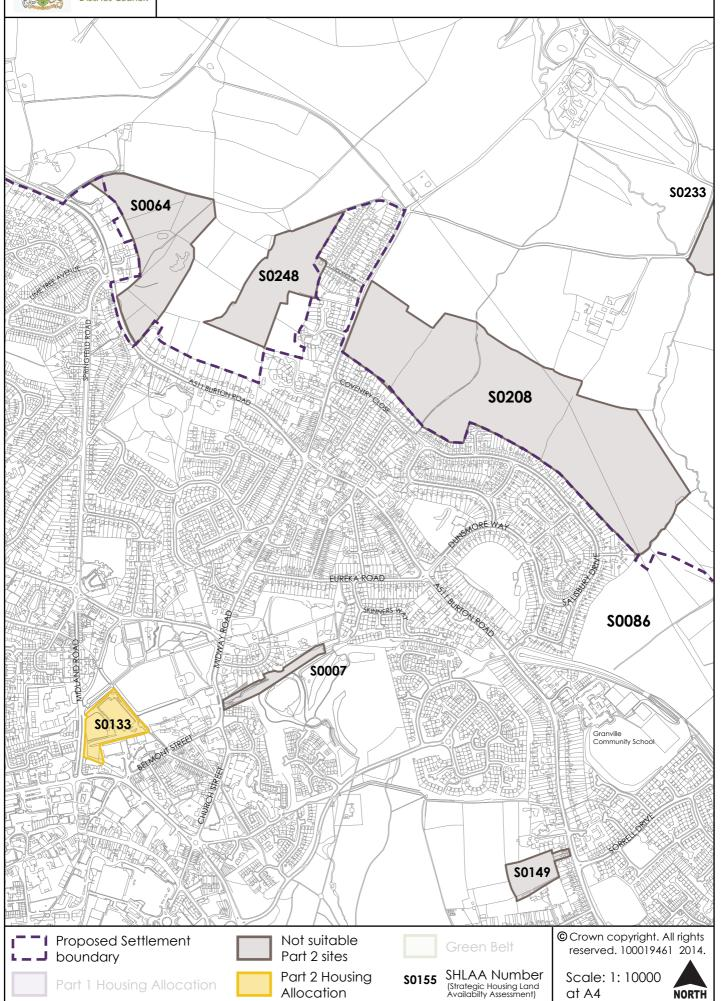


#### Housing Site Options - Swadlincote (1)



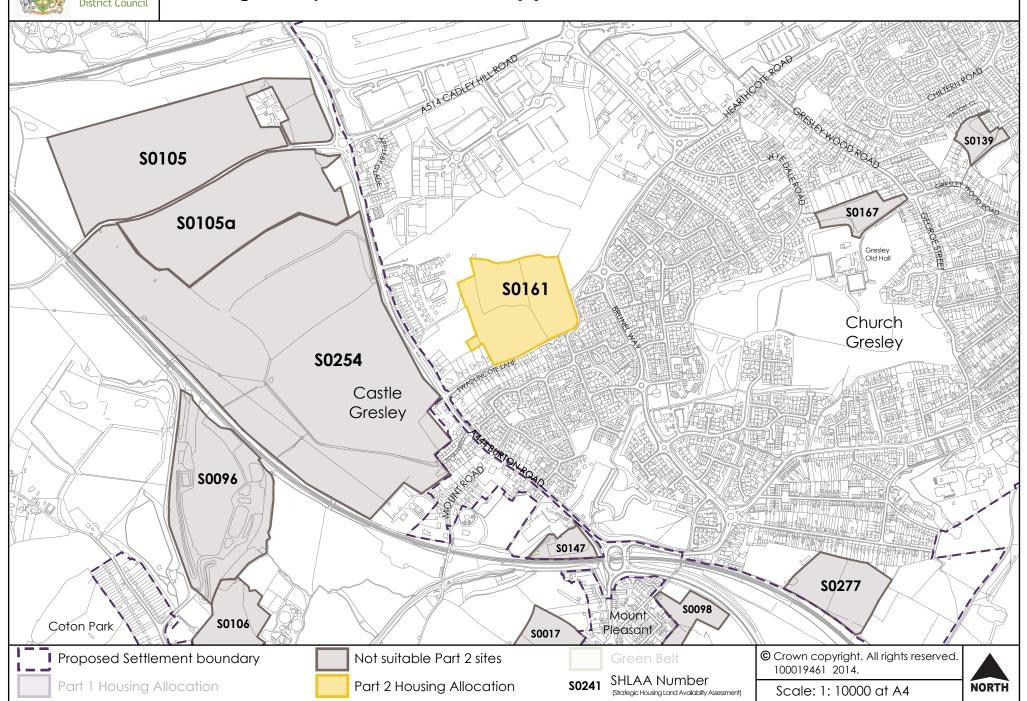


#### Housing Site Options - Swadlincote (2)



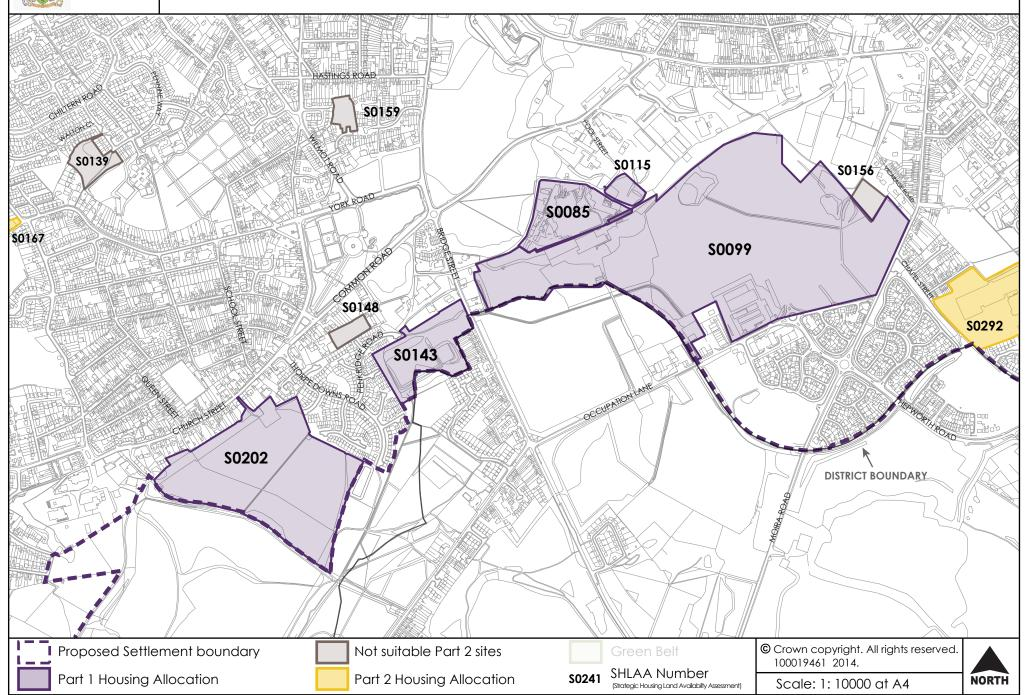


#### Housing Site Options - Swadlincote (5)



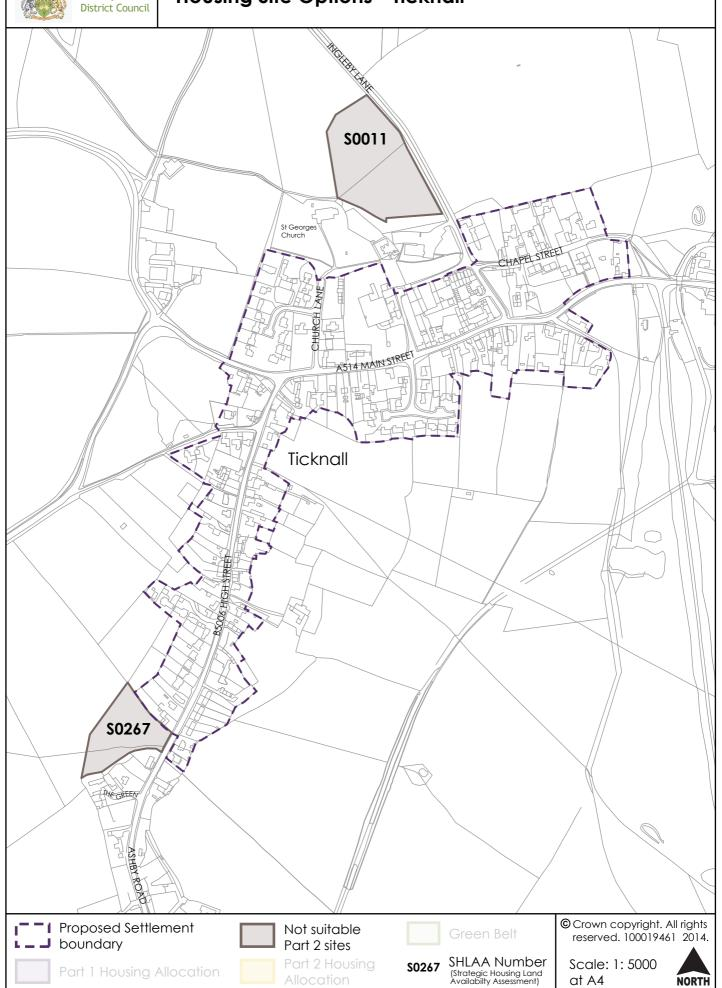


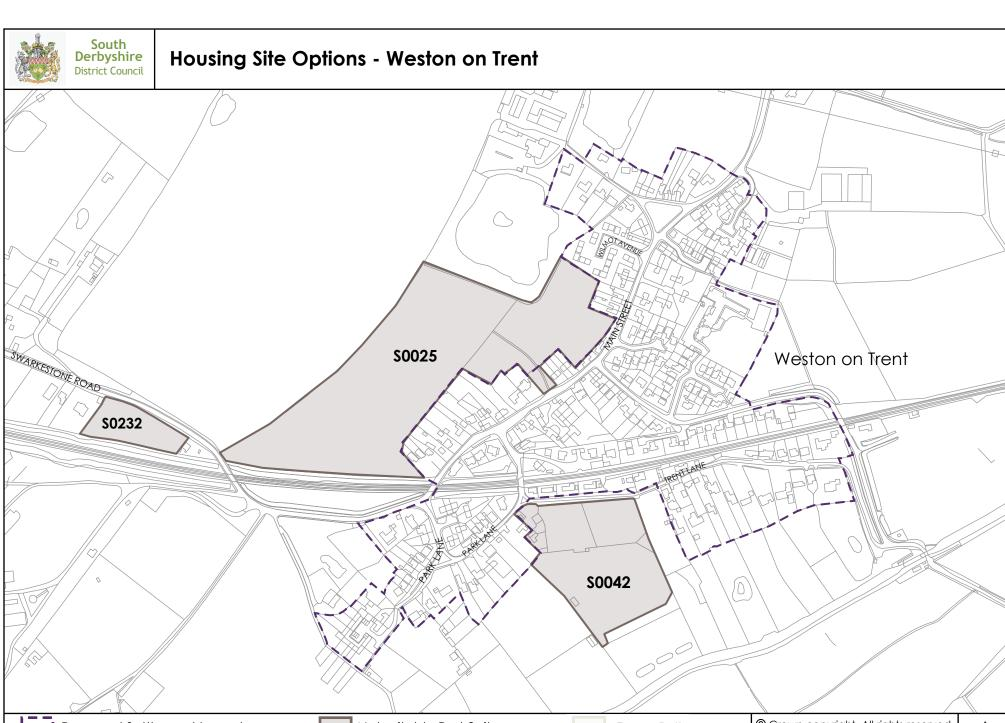
#### Housing Site Options - Swadlincote (4)





# **Housing Site Options - Ticknall**









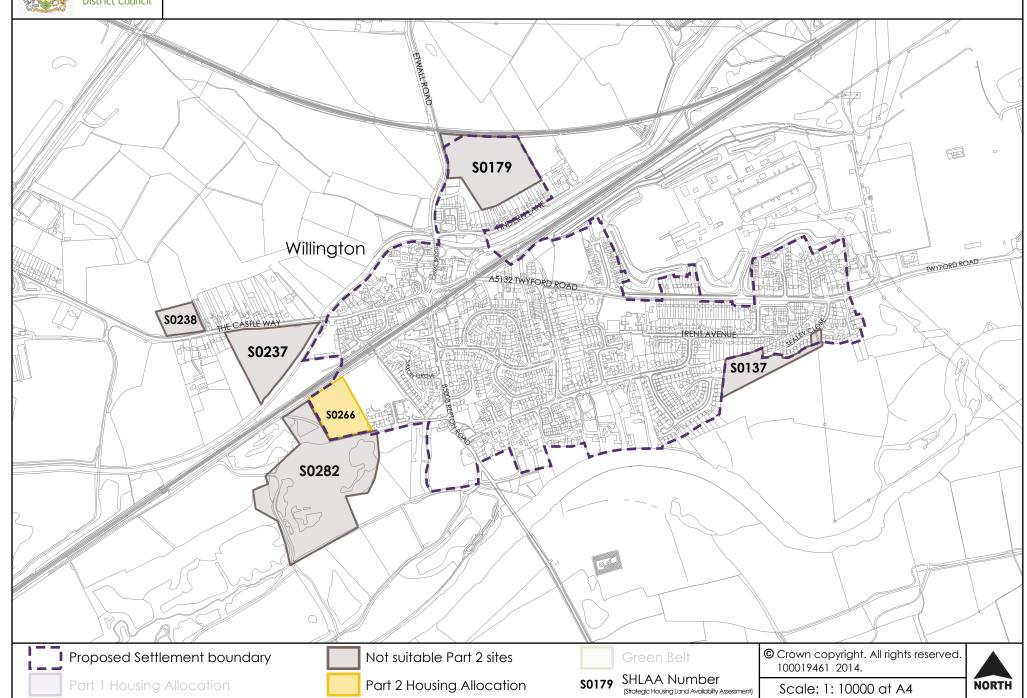
© Crown copyright. All rights reserved. 100019461 2014.

Scale: 1: 5000 at A4





#### **Housing Site Options - Willington**





#### **Housing Site Options - Scropton**

